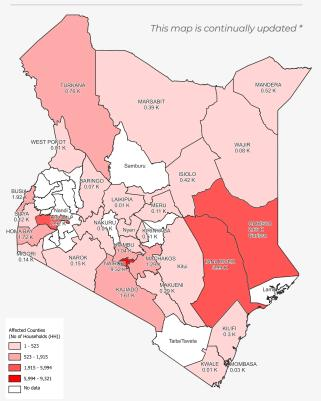
as of 26.04.24

AFFECTED AREAS



OUR INTERVENTIONS





with Health Outreaches



People Rescued



IDP Camps established





(SMS) Sent.



Distribution

FLOODS IMPACT



Fatalities

Schools












Roads









WHAT TO EXPECT

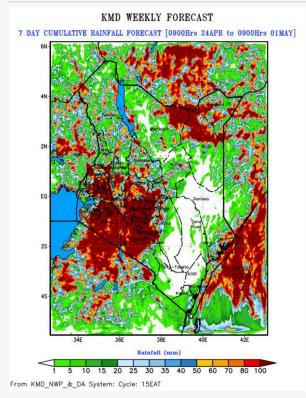


Rainfall is expected to continue over several parts of the country. Counties expected to receive heavy rainfall are Kakamega, Vihiga, Busia, Bungoma, Kisumu, Kisii, Nyamira, Migori, Siaya, Homabay, Kericho, Nandi, Bomet, Nakuru, Elgeyo Marakwet, West Pokot, Baringo, Uasin Gishu, Trans-Nzoia Narok, Nyeri, Muranga, Kirinyaga, Embu, Meru, Kiambu, Tharaka Nithi, Laikipia, Nyandarua, Nairobi, Turkana, Samburu, Marsabit, Garissa, Mandera, Wajir, Isiolo, Machakos, Makueni, Kitui, Kajiado and the Coastal



Already water levels from seven forks hydro stations are full. Ethiopian highlands, eastern side of Uganda are predicted to receive heavy rainfalls.

RAIN FORECAST 24th - 1st May



ADVISORY

Source: KMD

Communities in high-risk areas urged to adhere to advisories shared through mass media and sms (collaboration with Safaricom sent sms in 23 flood high risk counties).

Call KRCS toll free number 1199 for emergency support.